BHUVAN Geospatial Services

M. Arulraj
Sci / Engr – SG & Group Head
Bhuvan Geoportal and Web Services Group
BGWSA/NRSC/ISRO
arulraj_m@nrsc.gov.in

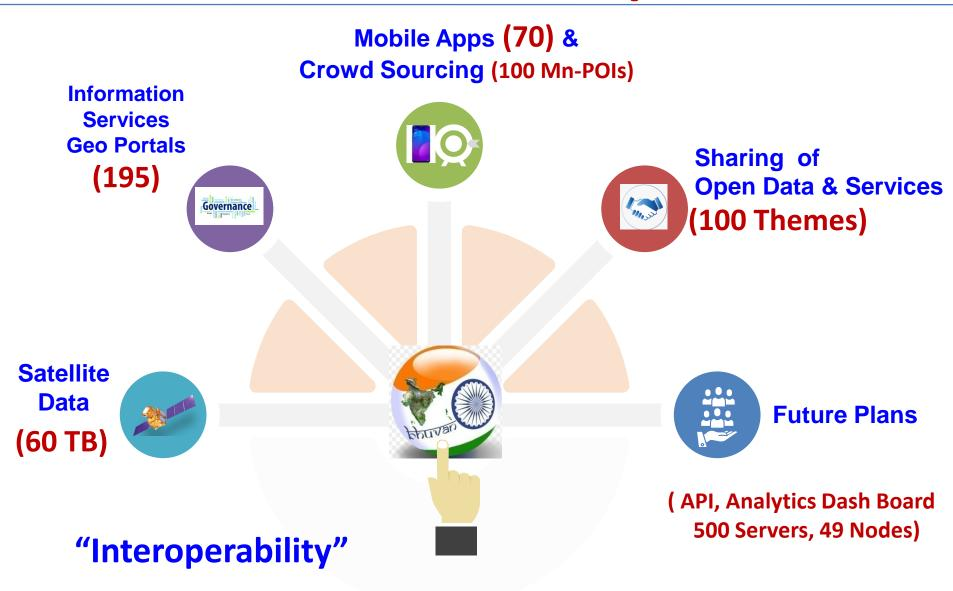
Bhuvan - ISRO Geoportal

Bhuvan (means earth in sanskrit) is a Geoportal platform of ISRO - hosts wide range of services that cover visualization of multi-date, multi-platform, multi-sensor satellite data, thematic maps, free data downloads, near real-time disaster services, apps for crowd sourcing and diverse geospatial applications.

- Geoportal launched in 2009 with imagery and map visualization services.
- Open Geospatial Consortium(OGC) compliance in 2010
- Versatile viewing platform with capabilities 2D/2.5D/3D.
- Free data downloads from Data Archive (NOEDA)
- Interactive thematic services as OGC Services Disaster Services, Special Applications
- **■** Evolved in to *g-Governance* platform using Open Source Solutions
- Moving towards web analytics and data science platform



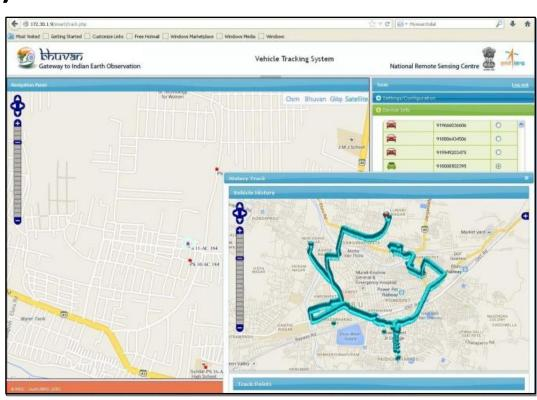
Bhuvan -ISRO Geoportal



Avg: Hits: 20 Million / Day from 63, 243 IPs; Total: Hits: 62 Cr; IPs: 10.00 Lakhs; NOEDA - 17 Lakhs

Capabilities / Tools

- Visualisation 2D, 2.5D, 3D, Panoramic View, 360° View, 3D Models
- Data Clearing House
- Services Thematic, Disaster, Weather, Ocean OGC Compliance
- Asset Mapping and Inventory Creations
- Planning and Development
- Monitoring & Evaluation
- Decision Making
- Reporting & Advisory
- Resources Management
- Location Based Services



Capabilities / Tools

Citizen Centric Tools

- Routing / Navigation
- Proximity / What's here Post, AP Health
- Multi-Lingual
- GIS Viewer (Text to Map)
- Add Layer Shape, KML, WMS, Raster
- Clip & Ship, Terrain Profile
- Mobile Apps Offline Cache, Panoramic View, 3D tile services

Decision Support Capabilities

- Vehicle Tracking Election Commission, Rythu Bazar
- Decision Support Dashboard Planner, Bihar Health
- Dynamic Print / Report Bihar, JSA, Tripura Forest
- Near Real Time SMS Alerts Forest Fire

Platform for Mapping and Crowdsourcing:

- Online Mapping Digitization, Editing, NR Census Map
- Mapper and Online shapefile Creation, Canal Progress monitoring AIBP
- Customized mappers for KFD, Postal, IWMP, NCERT



Capabilities / Tools

Geoprocessing Capabilities: Raster and Vector Analysis

- Analytics Dashboards, Citizen Information Board, Grid
- Raster Geoprocessing Bio Energy, Clean Ganga
- Time Series Temporal data, Transparency, Swipe, VIC
- On Demand EO Services NDVI
- Geoprocessing AOI, Query shell Thematic Services

Framework for Collaborations and Mashup

- API Proximity, Routing, Geocoding, Reverse Geocoding, Maps, Thematic Statistics, Trends based on theme/AOI, Geoid
- Collaborative Mapping School Bhuvan, Disaster
- Framework State, Country, International
 - State Portals, Mashups with State Dept.
 - SAARC Portal, Srilanka Data Viewer
- Grid based data to Spatial platform (VIC, IMD, NARL, Heatwave)



Data & Services

- Satellite Imageries visualization: 1 360 m, CartoSat- 1 & 2, LISS-IV, LISS-III, AWiFS, OCM, ScatSat,
- Administrative Boundaries:
 International, State, District, Taluk, Village, Cadastral
- Infrastructure: Golden Quadrilateral, NH, SH, DH, Village, Cart Track, Foot Path; Railway Tracks & Stations
- Hydrological datasets: Basin, Subbasin, watershed, Micro watershed, Drainage; Reservoir, Lakes
- Multi scale thematic data & maps (250K to 4K scale): Country to Town
 : 14 themes; Disaster
- Point of Interest: ATM, Banks, Post Office, Worship Places etc.(24+ Categories with more than 10 M)
- Data download: Satellite, Thematic & Project specific 75+

products, 14L+ downloads

•	OGC Compliance	10K+ Services
---	----------------	---------------

- Interoperable, Scalable, Customizable
- Load balanced & High Availability

Resolution	#layers
1m	3 Nos
1.5m	In Progress
2.5m	2 Nos
5m	2 Nos
25m	3 Nos
50m	10 Nos =
Corona	1 No








Bhuvan: Satellite images for Visualization

- Indian Remote Sensing Satellites Images of 56m to 1m spatial resolution
- > Satellite Photographic Block adjustment for high planimetric accuracy of CE90 5m using GCP Library.
- > Seamless country mosaics with feature continuity across Indian region for online mapping

SATELLITE DATA			
SI.No	Layer Name	Quantity	
1	AWIFS	14 Layers	
2	LISS-III	5 Layers	
3	AWIFS Ortho Tiles	47 Layers	
4	LISS-III Ortho Tiles	21 layers	
5	LISS-IV	2 Layers	
6	Cartosat-1 + LISS-IV MX (2.5m)	2 layers	
7	Cartosat-2S (1.5m)	1 layer	
8	HR Data - 1m	3 Layers	
9	HR Data - 0.5m	1 layer	
10	Cartosat-3 (0.3m)	1 layer partial	
11	Corona - Historical data	1 Layer	







IRS: AWIFS

IRS:LISS-IV

HR Satellite Data

○ 1m spatial Res.



IRS: LISS-III



IRS:Cartosat-12.5m spatial Res.



VHR Satellite Data
0.3m spatial Res

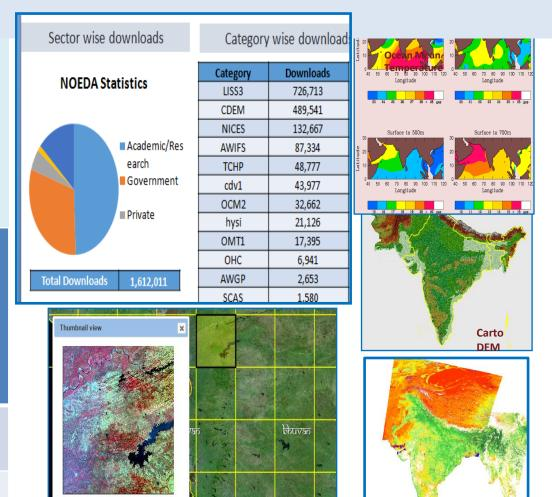
[&]quot;Number of hits of High resolution Satellite data is 707+ million numbers of hits in year 2021"

NRSC Open EO Data Archive(NOEDA): Free Download Data & Products

Unified Portal for providing free downloads of Project Specific, Theme specific and Satellite Data

Products

- ☐ Gateway for dissemination of NRSC in house generated products
- NOEDA Free Satellite data download is Orthorectified Image Tiles, with out contrast enhancement, as per SOI OSM series map..
- NICES (62 Products)
 - Terrestrial Products 25
 - Ocean Sciences Products 30
 - Atmospheric and Climate products 4
 - Cryospheric Products 3
- Digital Elevation Model
 - Three Versions of DEM
- Satellite Free data download
 - o AWiFS, LISS-III and Hysi



Total of 1,612,011 products were downloaded by users

(2, 47, 244 NICES products, 8, 29, 052 Satellite data tiles, 5, 54, 179 CartoDEM tiles)

ECVs- Environment and Climate Variables



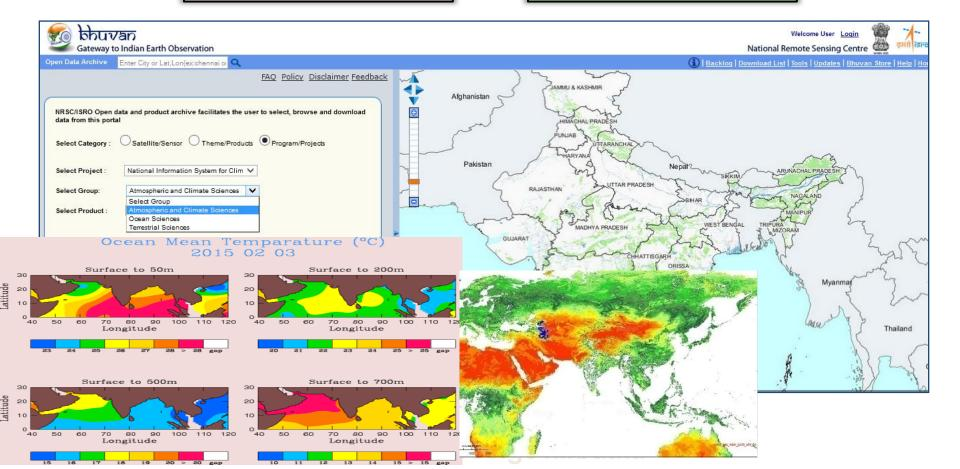
Terrestrial Sciences

Ocean Sciences

Atmospheric Sciences

Model Derived Products

Cryospheric Products



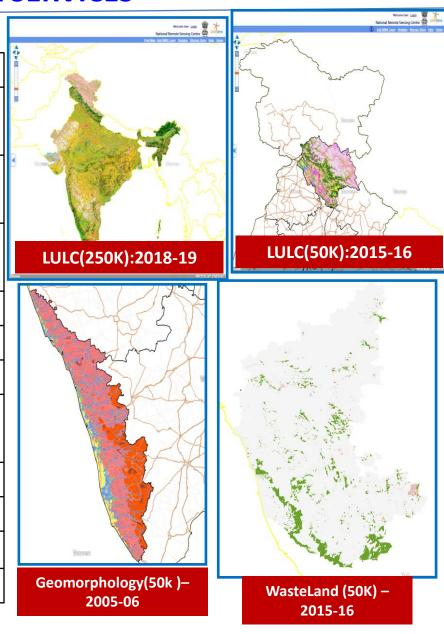
THEMATIC DATA SERVICES

THEMATIC LAYERS

S.No	Layer Name	Scale	Year
1	Land Use Land Cover –LISS-	1:50000	2005-06 / 2011-
	<u>3</u>		12/2015-16
	Land Use Land Cover -		
2	<u>AWiFS</u>	1:250000	2004-05 to 2018-19
	Land Use Land Cover-		
3	Carto L3	1:10000	2009-11
4	Land Degradation –LISS-3	1:50000	2005 - 06 / 2015/16
5	Urban Land Use - NUIS	1:10000	2006-07
6	Wastelands Monitoring	1:50000	2008-09 / 2015-16
	Glacial Lakes / Water		
7	<u>Bodies</u>	1:250000	Indian Himalayas
8	Geomorphology	1:50000	2005-06
9	<u>Lineament</u>	1:50000	
10	Flood Hazard	1:250000	1998-2007
11	Flood Annual Layers ers to select, browse and qu		1999 - 2010 hematic Datasets

Users to select, browse and query the Thematic Datasets

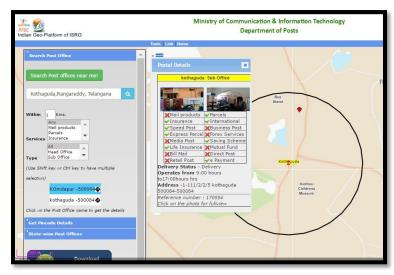
❖ Users can consume Thematic Datasets and integrate into their systems as OGC Web Services



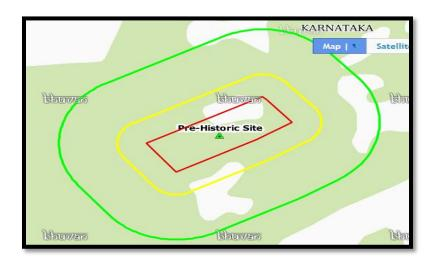
2,07,362 hits in Year 2021

Location Based Services

- Vaccination centers with COWIN APIs
- Citizen centric Application : Locate post offices, services, pin code search, AP CM Health Scheme (Hospital, Blood Bank)
- Election GIS: Polling booth location, Basic Minimum Facilities, Vehicle Tracking
- Geoprocessing for monument Authority of India
- Aadhaar/UIADI 2.0



Post office search



Archaeological Survey of India
Online Processing (Protected, Prohibited, Regulated)

Bhuvan -ISRO Geoportal

Mobile Apps (70) & Crowd Sourcing (100 Million)

Inventory, Monitoring – Before, During, After

	01111001	medically, monitoring belove, burning, the
PMAY-HFA	8452386	Monitoring – Direct Benefit Transfer
AP-Housing	6803541	Inventory, Repair Works
CDMA	1235143	Un Assessed, Under Assessed properties for taxation
IWMP	1218896	Monitoring and Impact Assessment

Health 1008745 Health Establishment Inventory – Public / Private

SISDP 752898 Asset Inventory for Gram Panchayat Dev Planning

PDMC 455067 Irrigation Infrastructure

61144034

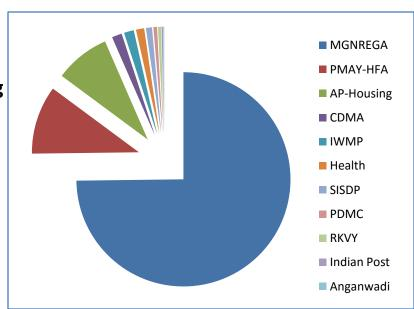
MGNRFGA

RKVY 377290 Agriculture Dev Programs

Indian Post 179981 Inventory, Beat Mapping

Anganwadi 116172 Inventory and Optimal Planning

Projects	3 months	1 year
MGNREGA	32,52,293	1,47,67,112
PMAY-HFA	4,39,804	38,07,896
IWMP	26,677	2,80,297
RKVY	13,806	1,46,287

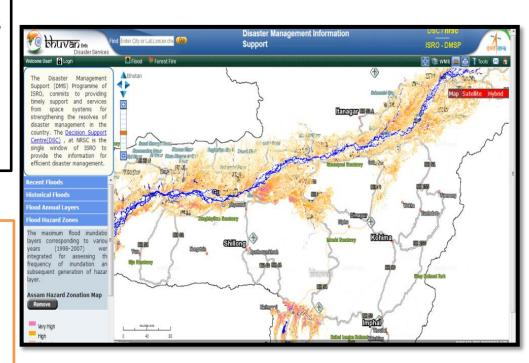


Bhuvan – Disaster Services

"Disaster Management Information Support"

Disaster Management Support from space systems for strengthening the disaster management in the country.

- Flood (2008 onwards- 792 maps)
- Forest Fire (2008 onwards, MODIS, SNPP, JPSS)
- Drought (Spatio, meteorological Indicators)
- Landslide
- Cyclone
- Earthquake (Magnitude GT 6)
- Content Management System Flood
- Framework for POI categorization
- Forest/Agriculture Fire Alert (SMS, Excel)
- Experimental Landslide Early Warning System -Alerts
- Configuration Online Mapper for Damage Assessment – Flood, Earthquake



https://bhuvan-app1.nrsc.gov.in/bhuvandisaster/

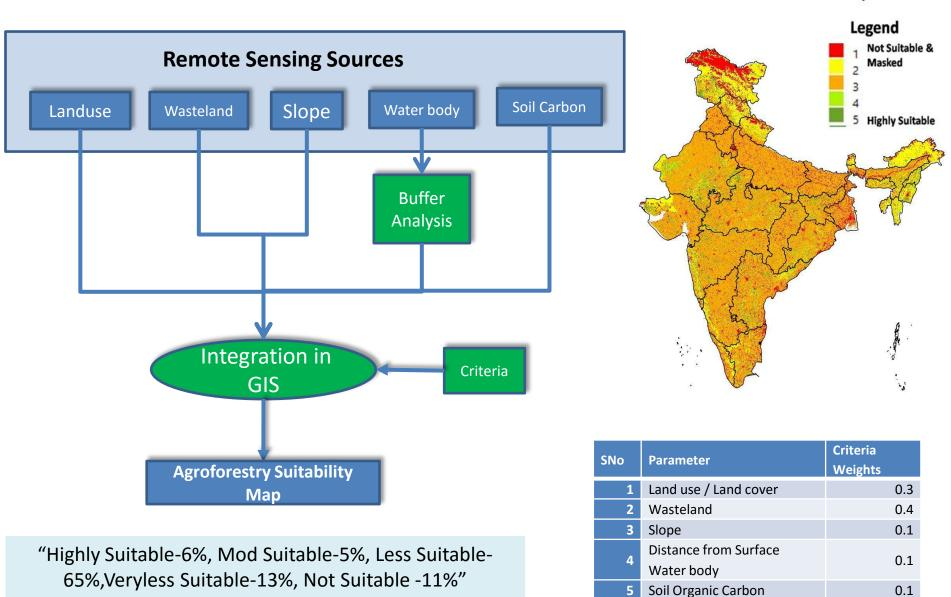
Ministry Applications – Central /State

- Agriculture
- Water Resources
- Culture
- Mines
- Communication & Information
 Technology
- Consumer Affairs, Food, Public Distribution
- Drinking Water supply and sanitation
- Earth Science
- Environment, Forest and Climate
 Change, Deltas
- Commerce and Industry
- Election Commission of India
- Finance
- Petroleum and Natural resources
- Ministry of Home Affairs

- Ministry of Education
- Ministry of Health and Family Welfare
- Housing and Urban Affairs
- Rural Development
- Jal Shakti
- Law & Justice
- Labour and Employment
- Minority Affairs
- Panchayati Raj
- Road Transport and Highways
- Science and Technology
- Statistics and Program Implementation
- Shipping
- Space
- Tribal Welfare
- Tourism
- Women & Child Development
- Youth Affairs & Sports

NITI AAYOG: Agro Forestry Site Suitability Index (ASI)





Total





Citizen Centric Application

AatmaNirbhar Bharat Abhiyan

- Citizen enablement platform from ISRO in collaboration with Industry
- Device agnostic An app for your favourite mobiles, tabs and desktops.
- Greater user experience Rich information at finger tips with optimised search
- Routing with ETA Routes with ETA based alternates.
- Locate and Connect with social media.
- Direct Use No Learning curve



Cached Seamless High Resolution satellite data across India



Progressive Web App

- Secure
- Mobile & Desktop Compatible
- Native App Experience
- Offline Application Availability



Satellite Image Services

- Visualization up to 1 meter
- PAN India coverage



Geo-tracking

- Geo-location (Desktop & Mobile)
- Geo-tracking (Mobile)



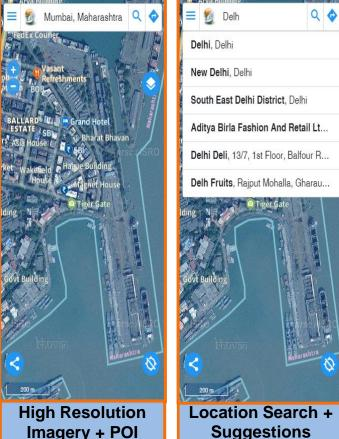
Route Direction

- Alternate Routes
- Time Sorted Routes
- Direction Advices



Location Share

- Social Media Platforms (Twitter, Facebook, Koo etc)
- Email
- Copy Link







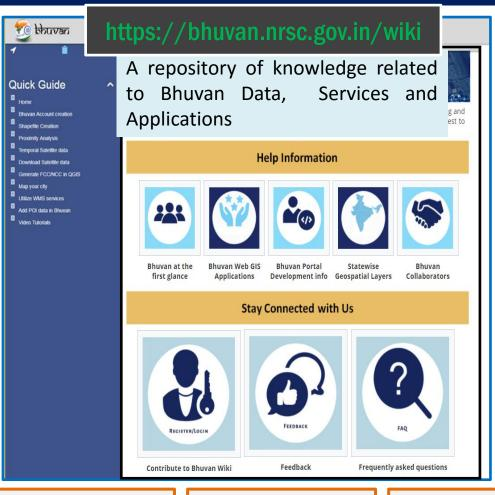



Search Location

Location Share



Bhuvan Wiki Act as Quick Guide





Bhuvan at the first glance:

Explains the applications related to Visualization and Free Downloads

Bhuvan Web GIS Applications

Explains the various applications related to Various sectors (Planning and Development, Resourc e Management ,etc)

Collaborators:

Explains list of Bhuvan Collaborator as well as information on How to collaborate with Bhuvan

Quick Guide:

For most asked tools or Geoprocessing tools for students and research community

Developers

Explains the technology used for developing the portal and its applications

Applications in Progress

Central Ministry

- Aadhar 2.0
 - MoU in Progress to locate and navigate to Aadhar Centres and Admin module for inspection
- PMJVK Ministry of Minority Affairs
 - Mapping of Assets and Integration with MIS
- UMANG
 - API for UMANG Mobile App & Integration of Direct Benefit Transfer (DBT) schemes
- Water Body Information System 2.0
 - Adding Daily Data and Quality Information
- Agroforestry Site Suitability Index NITI Aayog
 - Multi Criteria Decision Analysis (MCDA)

States

- Swachh Auto Trolley (SAT) Tracking,
 - Planning and Tracking SAT; 134 ULBs
- Udhampur Water Resources Information System
- Gujarat WRIS
 - Mapping of Water Resources Infrastructure (Canal, Structures)
- > Tumkur GIS
 - MoU in progress with IIM Bangalore for Village Resources Development Plan

User Centric

- Time Lapse
 - AWiFS, LISS III, NDVI, VF, LULC 250K, Snow Fraction, Atmosphere River, Flood
- My Bhuvan,
 - Customizable user specific project with Plug & Play Layers, Tools

DATA SCIENCE AND MACHINE LEARNING RESEARCH INITIATIVES

Topics identified



- Hotspot Analysis using temporal land use maps
- Land Use Dynamics @ Village Level 9 fold Classification
- Know Your Natural Resources Citizen Centric App
- Feature Extraction TOF, Wind Mills, Drainage Interventions, ESS
- Correlating MGNREGA Interventions with SOM and CI
- [Mapping the Dynamics of Settlement Areas]
 [Climate Data Analysis]

Citizen Centric Services on Natural Resources

Integration of Natural Resources, Project Specific and Thematic Data

LULC 50, 10K

Assets Information from different flagship programs

Soil, Cadastral, Infrastructure

Watershed, Drainage, River, Hydrological Boundaries

Project Specific (Property Tax, Forestry, Irrigation Projects) Data

Geomorphology, Wasteland, Land Degradation, Ground Water

Slope, DEM

HRS Satellite Data



- Data Warehouse of Geospatial Data
- Service to all Bhuvan Applications
- Citizen Centric App

- Potential of Natural Resources
- Useful for Planning for Government Agencies
- Natural Resources Management
- Augmenting service to Citizen Centric Apps

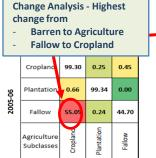
LULC Hotspot Analysis

The hotspot analysis finds statistically significant spatial clusters that have very low probability of spatial randomness

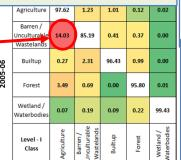
ery low probability of spatial randomnes

Potential Applications:

- Identification of Areas with Dynamic Changes
- Identifying suitable measures for strengthening Natural
 Resources



2015-16

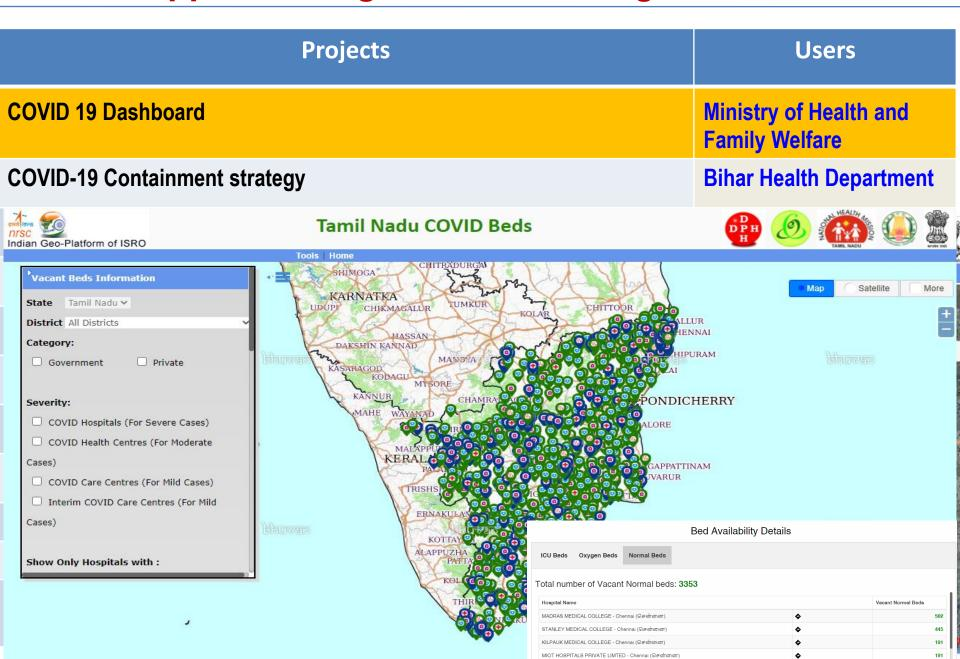


Way forward:
Hotspot analysis to find statistically significant spatial clusters to fulfill the potential applications using 1:250,000 LULC data

over 14 years.

Change matrices (%area watues)

Support through Bhuvan during COVID-19



Plan for enhanced outreach of Bhuvan Geoportal

- Improvement in Bhuvan web page through Industry
- Mass Outreach: Lecture in Popular Social media (Facebook, Twitter, You Tube) Nov 2020
- Digital Marketing: Search engines, websites, social media, email, and mobile apps (Google marketing insights 48% of consumers start their inquiries on search engines, 33% look to brand websites and 26% search within mobile applications.)
- Regular Training Programme: 6 Overview training / year
- Customized training to user departments
- NITI Aayog: Reviving Interaction with ministry and series of workshop to all ministries
- > Ideation: Interaction with Academics on latest trends
- > Similar like **NCERT** syllabus, **UGC**, **AICTE** (Mappapthon , Hackathon with IITB, AICTE)
- ➤ All ministry pages are having Citizen view **JanMGNREGA** provides input to Ministry
- Collaboration & Cooperation with Industry and Start-ups: Mechanism is being worked out for doing ease of business.
 Thanks !!!